
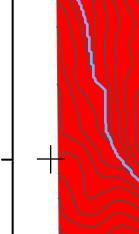
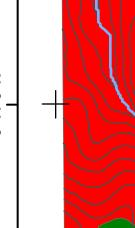



DETAILED LANDSLIDE AND FLOOD HAZARD MAP OF LANUZA, TANDAG CITY (CAPITAL) AND CORTES, **SURIGAO DEL SUR, PHILIPPINES 4219-III-7 MAMPI QUADRANGLE** 126°4'0"E

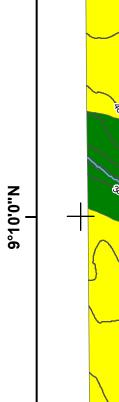


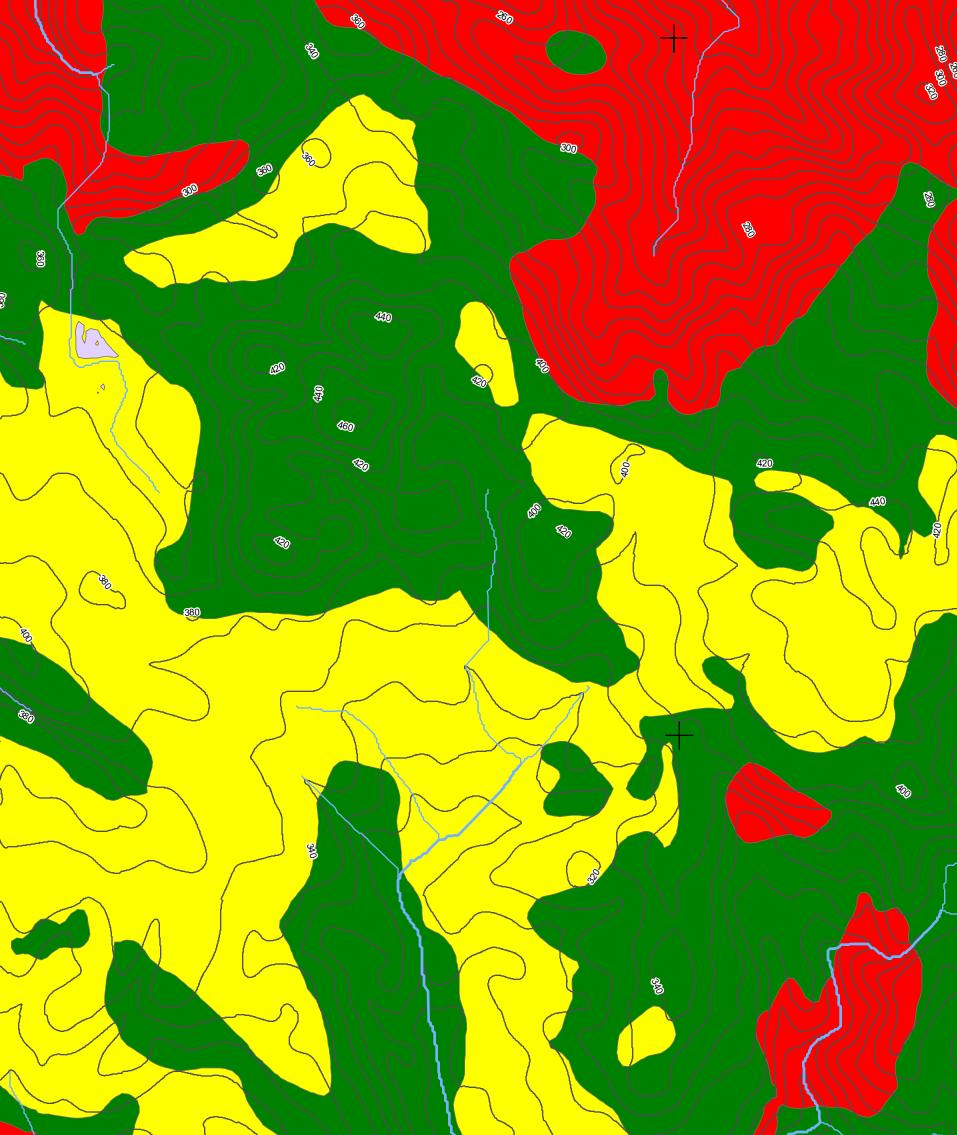
126°3'0"E













126°3'0"E

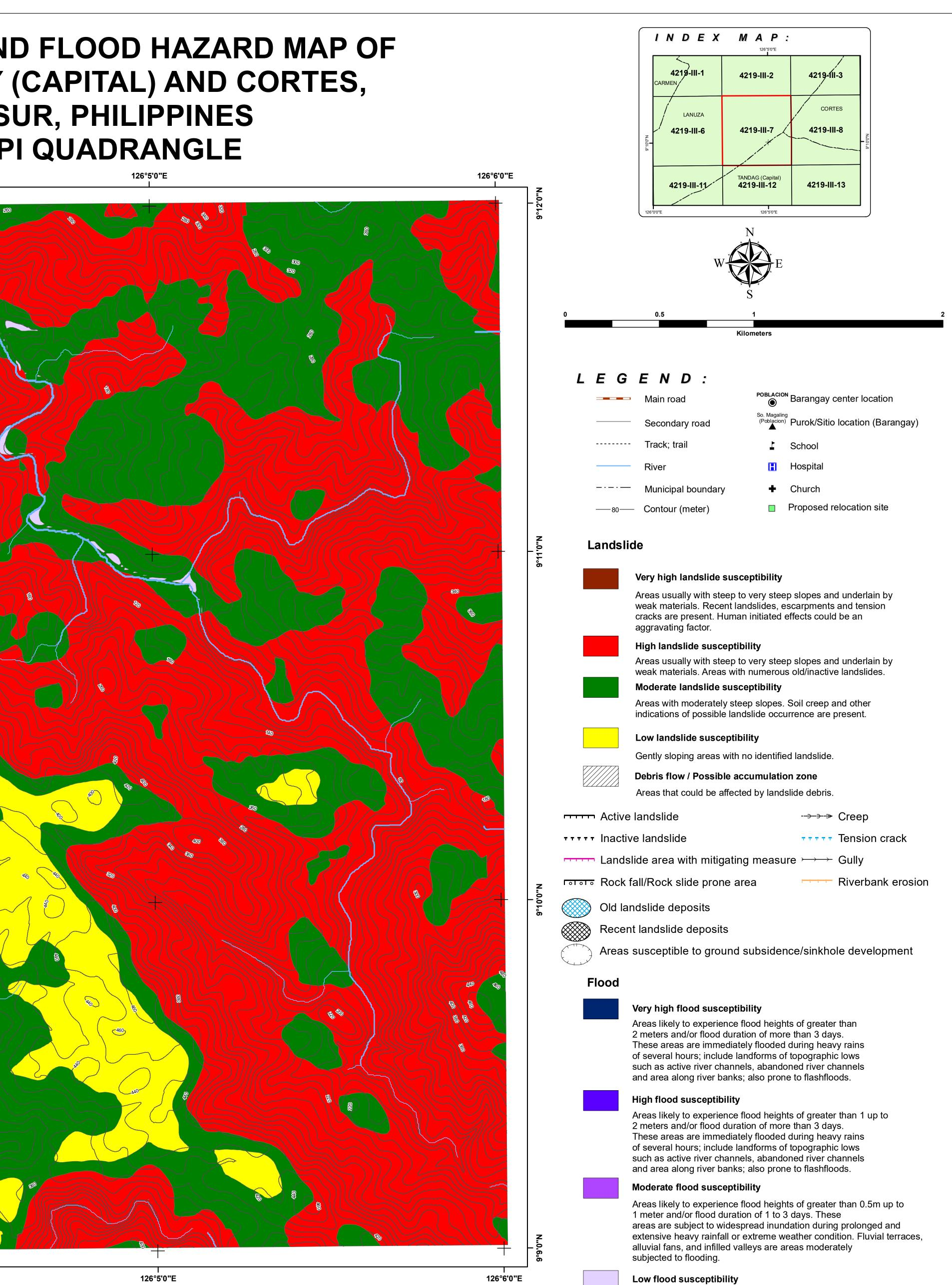
126°4'0"E



DEPARTMENT OF ENVIRONMENT AND NATURAL RESOURCES **MINES AND GEOSCIENCES BUREAU** North Avenue, Diliman, Quezon City

Data Sources : MGB Geohazard Assessment Team Lands Geological Survey Division Geosciences Division MGB Regional Office XIII National Mapping and Resource Information Authority

ALL RIGHTS RESERVED **PUBLISHED DECEMBER 2015** GIS Processing :



Coordinate System :

Spheroid :.... Clark 1866 Datum :..... Luzon 1911

Mapping scale 1:10,000

Areas likely to experience flood heights of 0.5 meter or less and/or flood duration of less than 1 day. These areas include low hills and gentle slopes. They also have sparse to moderate drainage density.

Direction of rising floodwater Direction of receding floodwater



 $\overset{1.2}{\otimes}$ Flood depth (meter)

Flashflood exit point