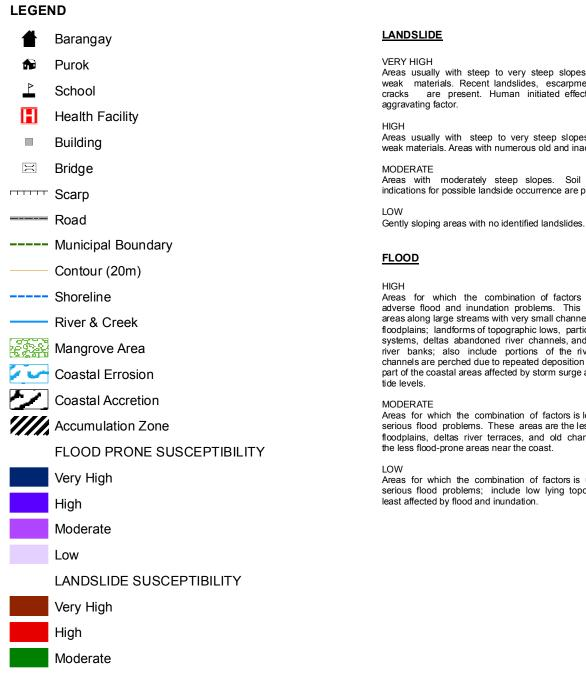


GEOHAZARD MAP 4121-IV-19 QUADRANGLE

Coverage:



VERY HIGH
Areas usually with steep to very steep slopes and underlain by
weak materials. Recent landslides, escarpments and tension
cracks are present. Human initiated effects could be an
aggravating factor.

Areas usually with steep to very steep slopes and underlain by weak materials. Areas with numerous old and inactive landslides.

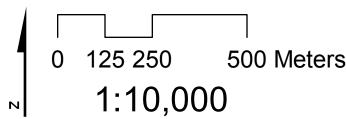
Areas with moderately steep slopes. Soil creep and other indications for possible landside occurrence are present.

Areas for which the combination of factors is likely to create adverse flood and inundation problems. This category includes areas along large streams with very small channel slopes and broad floodplains; landforms of topographic lows, particularly active river systems, deltas abandoned river channels, and areas adjacent to river banks; also include portions of the river system where channels are perched due to repeated deposition of sediments; and part of the coastal areas affected by storm surge and fluctiating sea

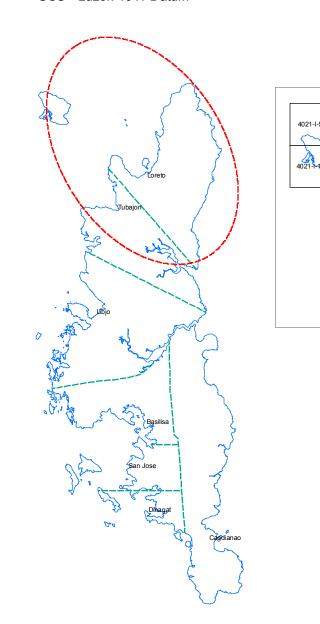
MODERATE
Areas for which the combination of factors is less likely to create serious flood problems. These areas are the less-inundated of the floodplains, deltas river terraces, and old channels; also include the less flood-prone areas near the coast.

LOW

Areas for which the combination of factors is unlikely to create serious flood problems; include low lying topographic landforms least affected by flood and inundation.



GCS - Luzon 1911 Datum



DINAGAT PROVINCE INDEX MAP



Department of Environment and Natural Resources
MINES AND GEO-SCIENCES BUREAU

Caraga Regional Office No. 13 Km. 02, National Highway, Surigao City Tel 086-8265256 http://www.mgbr13.ph info@mgbr13.ph