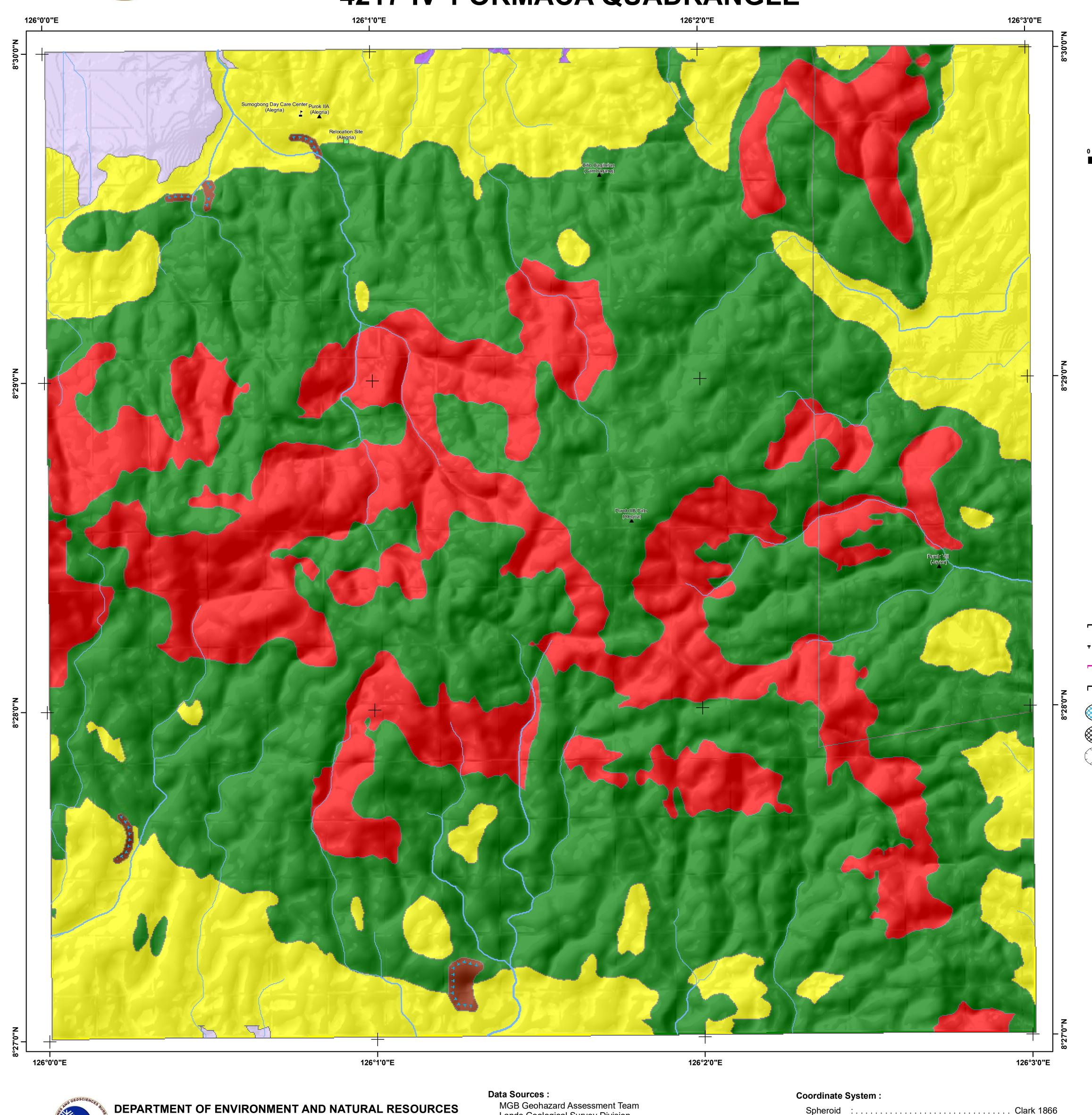
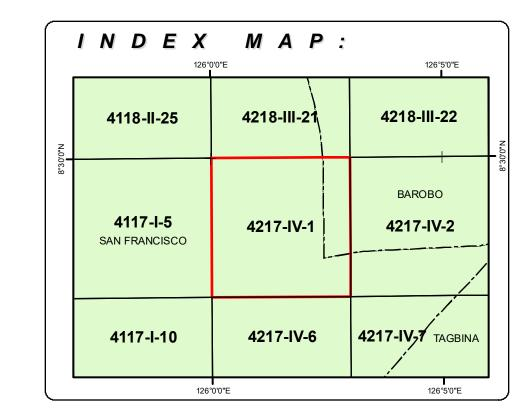



# DETAILED LANDSLIDE AND FLOOD HAZARD MAP OF SAN FRANCISCO, AGUSAN DEL SUR; AND BAROBO, SURIGAO DEL SUR, PHILIPPINES 4217-IV-1 ORMACA QUADRANGLE







#### L E G E N D

Main road

Secondary road

Track; trail

River

Municipal boundary

POBLACION

Barangay center location

Purok/Sitio location (Barangay)

Purok/Sitio location (Barangay)

Lack School

Hospital

Church

#### Landslide

Very high landslide susceptibility

Areas usually with steep to very steep slopes and underlain by weak materials. Recent landslides, escarpments and tension cracks are present. Human initiated effects could be an aggravating factor.

High landslide susceptibility

Areas usually with steep to very steep slopes and underlain by weak materials. Areas with numerous old/inactive landslides.

Moderate landslide susceptibility

Areas with moderately steep slopes. Soil creep and other indications of possible landslide occurrence are present.

Low landslide susceptibility

Gently sloping areas with no identified landslide.

Debris flow / Possible accumulation zone

Areas that could be affected by landslide debris.

Rock fall/Rock slide prone area Riverbank erosion

Old landslide deposits

Recent landslide deposits

Areas susceptible to ground subsidence/sinkhole development

#### Flood

## Very high flood susceptibility

Areas likely to experience flood heights of greater than 2 meters and/or flood duration of more than 3 days. These areas are immediately flooded during heavy rains of several hours; include landforms of topographic lows such as active river channels, abandoned river channels and area along river banks; also prone to flashfloods.

High flood susceptibility

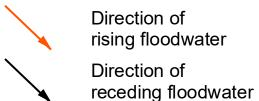
Areas likely to experience flood heights of greater than 1 up to 2 meters and/or flood duration of more than 3 days. These areas are immediately flooded during heavy rains of several hours; include landforms of topographic lows such as active river channels, abandoned river channels and area along river banks; also prone to flashfloods.

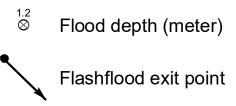
#### Moderate flood susceptibility

Areas likely to experience flood heights of greater than 0.5m up to 1 meter and/or flood duration of 1 to 3 days. These areas are subject to widespread inundation during prolonged and extensive heavy rainfall or extreme weather condition. Fluvial terraces, alluvial fans, and infilled valleys are areas moderately subjected to flooding.

### Low flood susceptibility

Areas likely to experience flood heights of 0.5 meter or less and/or flood duration of less than 1 day. These areas include low hills and gentle slopes. They also have sparse to moderate drainage density.





ata Sources :

MGB Geohazard Assessment Team
Lands Geological Survey Division
Geosciences Division MGB Regional Office XIII
National Mapping and Resource Information Authority

GIS Processing:

MINES AND GEOSCIENCES BUREAU

North Avenue, Diliman, Quezon City

ALL RIGHTS RESERVED PUBLISHED DECEMBER 2015

Lands Geological Survey Division

Mapping scale 1:10,000

Projection:.....Transverse Mercator

Datum :..... Luzon 1911